City of Fort Wayne Public Meeting

April 21, 2022



Hillegas Road Widening Project Phase 1 – State Blvd to North of E. Butler Rd. Phase 2 – North of E. Butler Rd to W. Coliseum Blvd





Hillegas Road Widening Project

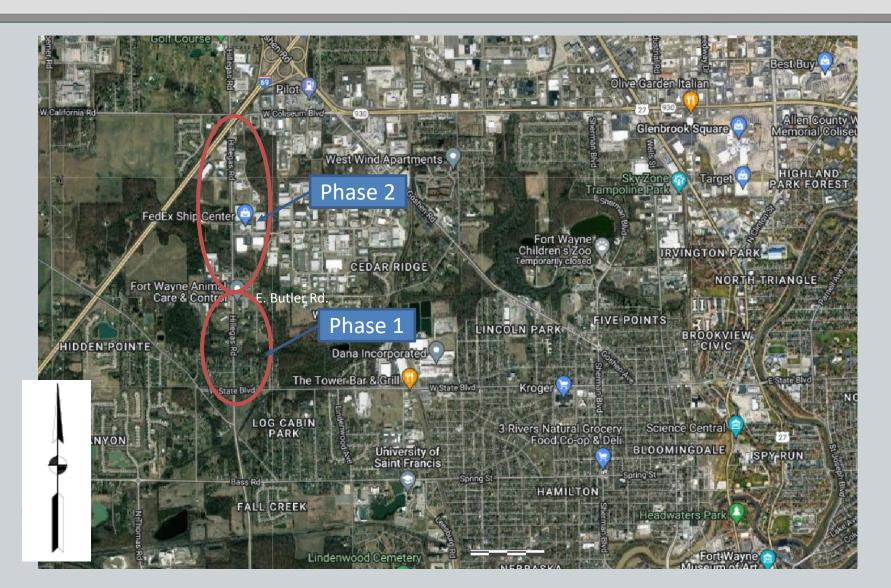


- 1. Purpose & Need
- 2. Overview of Project
- 3. Tentative Project Timeline
- 4. Open House



1. Purpose & Need





1. Purpose & Need



Purpose

Enhance traffic mobility, improve vehicular and pedestrian safety, and address increasing traffic.

Need

Support the land use, economic development and growth objectives of metropolitan transportation plans established by Northeast Indiana Regional Coordinating Council (NIRCC) by adding travel lanes to Hillegas Road to improve safety and drainage.








1. Purpose & Need



- Existing segment of Hillegas Road is inadequate to support the current vehicular
 - Current Vehicular Traffic = 19,958 AADT
 - Future Vehicular Traffic = 24,100 AADT
- Vehicular Safety
 - From 2018 to 2020, eighty-nine (89) vehicular accidents occurred in the project area
 - Over 11.2% of the total crashes were rear end collisions
 - Two (2) were head on crashes
 - Twenty-nine (29) of the crashes included injuries
 - Future traffic volumes function at a Level of Service (LOS) E





Hillegas Road Widening Project



Project Scope:

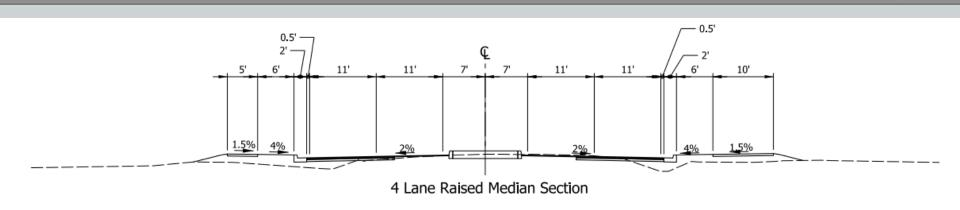
- Corridor Widening
 - 4 Lane Section with Curb & Gutter
 - Turning lanes
- Intersection Improvements
- New Sidewalks & 10' Multi-use trail
- Replacement of Small Structures at Sargent Ditch and Prange Drain
- Stormwater Improvements
- Green Infrastructure
- New Street Lights

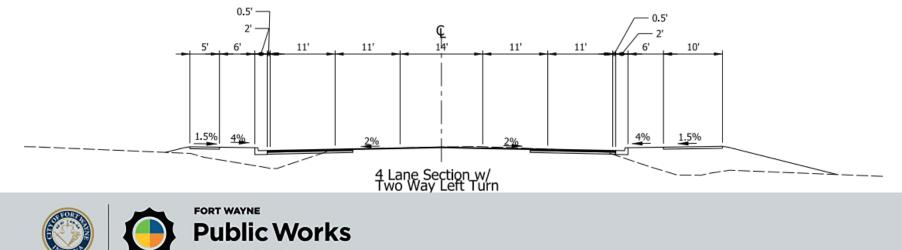




Hillegas Road Widening Project

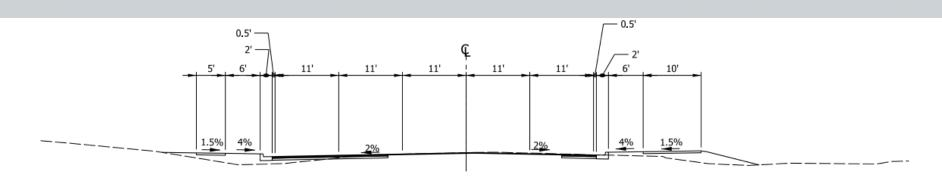




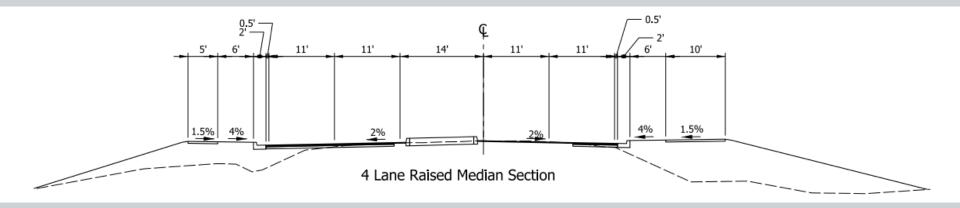


In Your Neighborhood





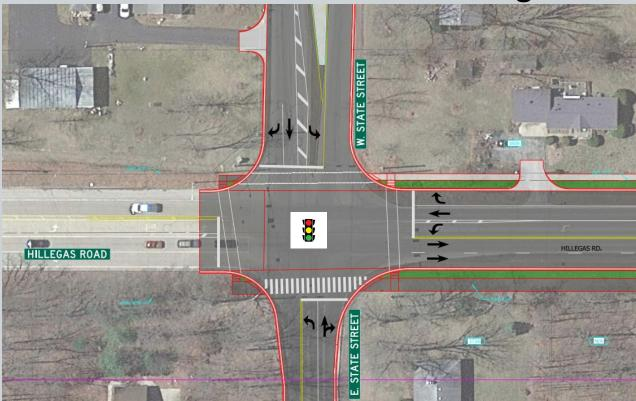
4 Lane Section w/ 11' Left Turn Lane







Intersection of E. State & Hillegas:





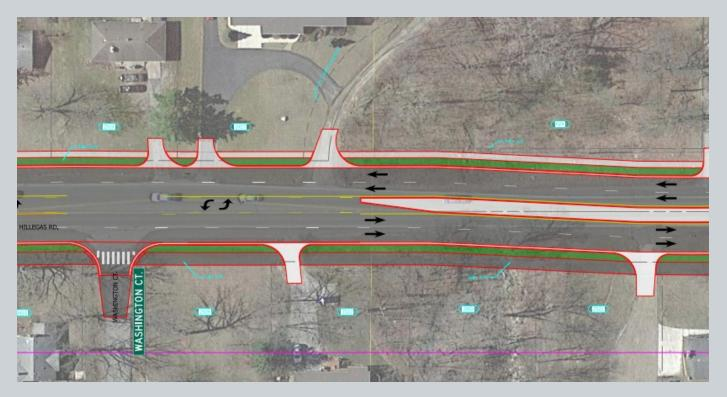








Pavement Shift Right - N of Washington Ct.

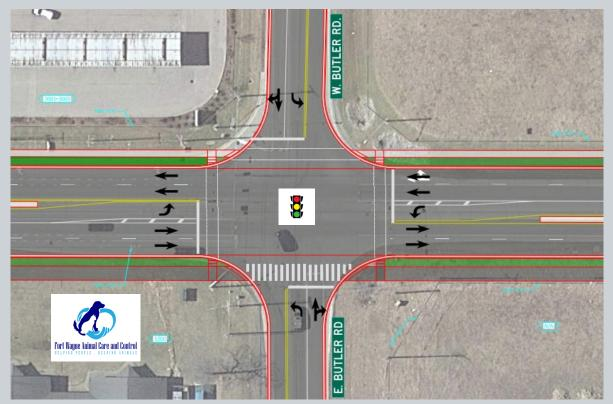








Intersection of E. Butler & Hillegas:













Phase 1 and 2 Break Point





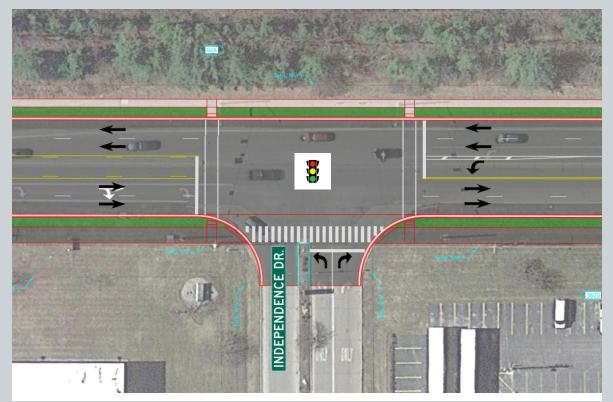








Intersection of Independence Dr. & Hillegas:













Pavement Shift back to left - S of Kraft Pkwy

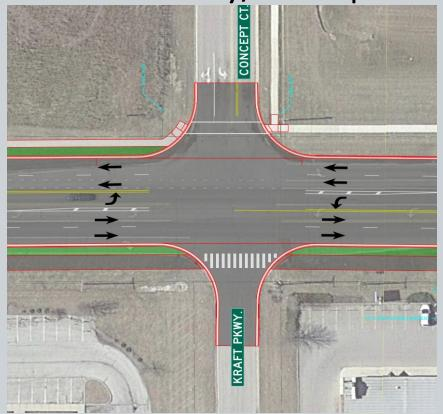








Intersection of Kraft Pkwy/Concept Ct & Hillegas:





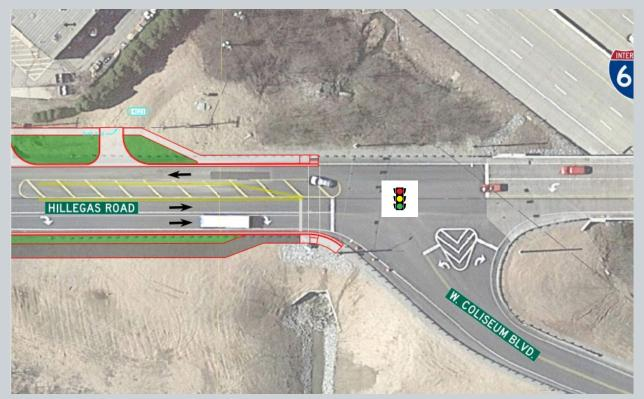








Intersection of W. Coliseum Blvd.& Hillegas:









3. Tentative Project Timeline



Stage 2 (Preliminary Plans)Public HearingEnvironmental DocumentRight-of-Way AcquisitionFinal Public MeetingStage 3 (Final Plans)

Spring 2022 Fall 2022 Spring 2023 Summer 2023 Summer 2023



3. Tentative Project Timeline



Final TracingsWinter 2023Construction - Phase 12024State Blvd to North of E. Butler Rd.2025/2026Construction - Phase 22025/2026North of E. Butler Rd to W. Coliseum Blvd



4. Open House



- Visit with Project Staff
- Review Preliminary Plan View Plans
- Give Input on Current Issues
 - Stormwater
 - Traffic
- Discuss Concerns







Project Contacts



City of Fort Wayne:

Patrick Zaharako, PE, MBA - City Engineer <u>Patrick.Zaharako@cityoffortwayne.org</u> (260) 427-2789

GAI Consultants:

Jay Stankiewicz, PE – Project Manager j.stankiewicz@gaiconsultants.com (260) 449-1645

Indiana Department of Transportation:

Alex Zembala, P.E. – Senior Project Manager

azembala@indot.in.gov

(260) 969-8293



Kelly White, PE - Assistant City Engineer Kelly.White@cityoffortwayne.org (260) 427-2693

Michael Siffer, P.E., PTOE – Technical Leader <u>m.siffer@gaiconsultants.com</u> (260) 969-8870



